

333 W 13TH ST | WICHITA, KS 67203

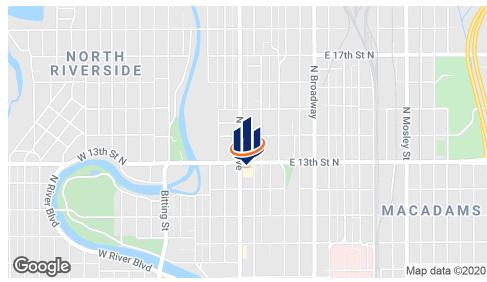


TIM FRANZ | 312.676.1874 | TIM.FRANZ@SVN.COM MATT MCPARLAND | 312.414.0434 | MATT.MCPARLAND@SVN.COM



Property Summary





Sale Price **\$3,244,000**

OFFERING SUMMARY

Building Size: 15,120 SF
Price / SF: \$214.55

Cap Rate: 9.0%

NOI: \$292,000

PROPERTY HIGHLIGHTS

- Absolute NNN
- Walgreens Corporate Guarantee with Long Operating History
- Abundant Parking I 42 Spaces
- 10 Minute Drive to Wichita Mid-Continent Airport
- Population over 95,000 in 3 Miles
- Nearest Store is 3.5 Miles Away
- 2 Miles From Downtown

Property Description





PROPERTY OVERVIEW

SVN Chicago is pleased to present the sale of this 15,120 square foot Walgreens. This absolute net lease Walgreens has approximately one year remaining along with 8, 5-year renewal options which permit Walgreens to occupy the Property until 2061. Walgreens has been at this location since 2001 with the original lease term expiring May 2021. Walgreens is the largest drug retailing chain in the United States and has over 8,175 locations in the U.S.A. Walgreens is publicly traded on the New York Stock Exchange [WBA] with a market capitalization in excess of \$73 billion.

LOCATION OVERVIEW

This 15,120 square foot Walgreens is located on the southeast corner of Waco & 13th street which sees over 25,000 vehicles per day. During the academic year, the store benefits from North High School located across the street which enrolls over 2,000 students. This store is approximately 2 miles from Downtown Wichita and serves a dense population of 90,000 in 3 square miles.

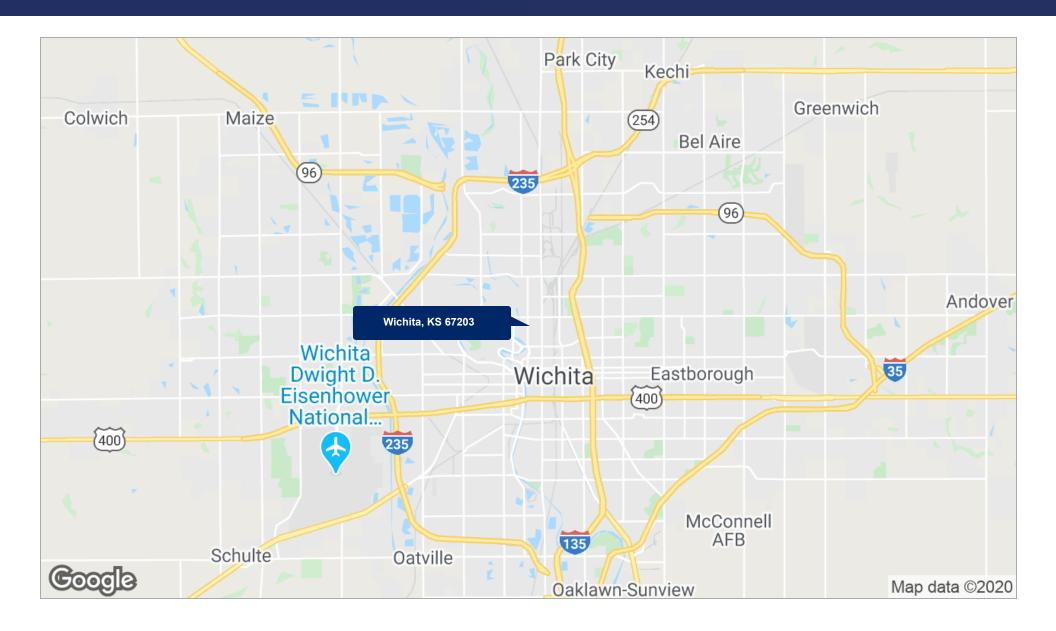
Additional Photos



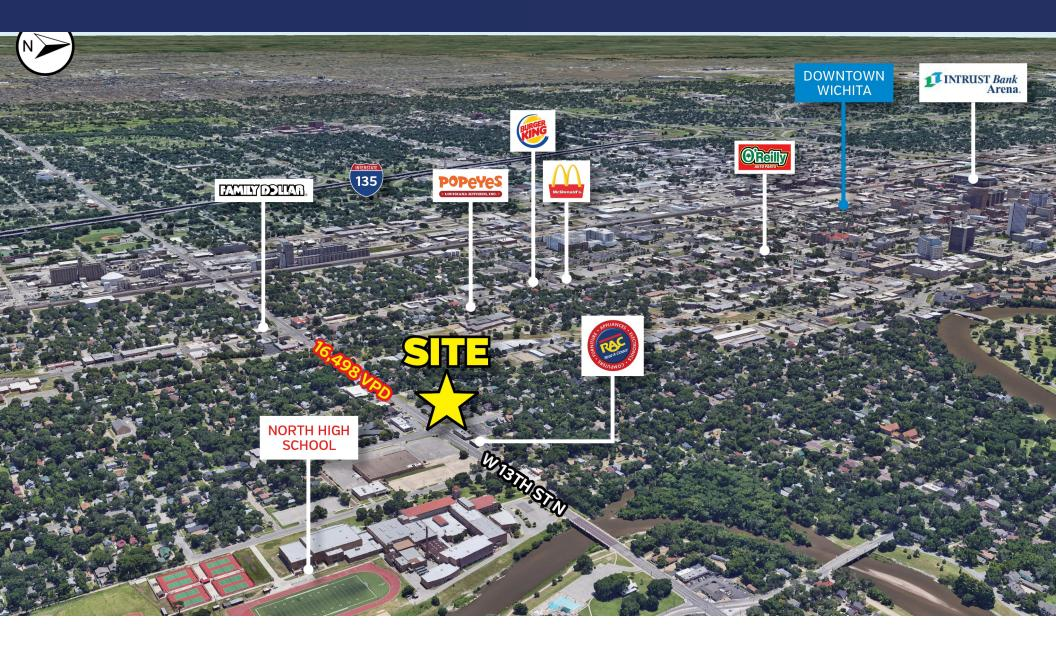




Location Maps



Map Aerial



Site Aerial



Rent Roll

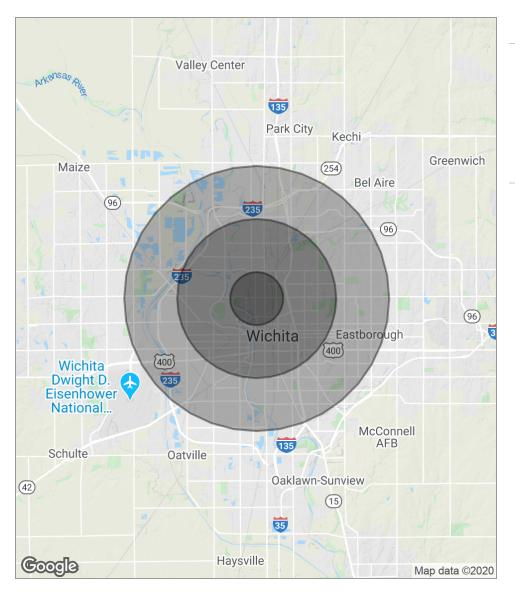
| | | | | | Walgreen: 333 West 13th Stree | | (S | | | |
|-----------------------|-------------|------------------|--------------|--------------|----------------------------------|--------------|-------------|---------------------------|----------|-----|
| | | | LEASE TERM | | RENT | | | J | Annual | |
| TENANT. NAME | Square Feet | % Share | Begins | Ends | PSE | Annual | Monthly | _ | _Annual_ | PSF |
| Walgreens | 15,120 | 100.00% | June 1, 2001 | May 31, 2021 | | | | CAM/TAX/ INS :_ Total: | NNN | NNN |
| | - 1 | Current | June 1, 2001 | May 31, 2021 | \$19.31 | \$292,000.08 | \$24,333.34 | | | |
| | | Option 1 | June 1, 2021 | May 31, 2026 | \$19.31 | \$292,000.08 | \$24,333.34 | | | |
| | | Option 2 | June 1, 2026 | May 31, 2031 | \$19.31 | \$292,000.08 | \$24,333.34 | | | |
| | | Option 3 | June 1, 2031 | May 31, 2036 | \$19.31 | \$292,000.08 | \$24,333.34 | | | |
| | | Option 4 | June 1, 2036 | May 31, 2041 | \$19.31 | \$292,000.08 | \$24,333.34 | | | |
| | | Option 5 | June 1, 2041 | May 31, 2046 | \$19.31 | \$292,000.08 | \$24,333.34 | | | |
| | | Option 6 | June 1, 2046 | May 31, 2051 | \$19.31 | \$292,000.08 | \$24,333.34 | | | |
| | | Option 7 | June 1, 2051 | May 31, 2056 | \$19.31 | \$292,000.08 | \$24,333.34 | | | |
| | | Option 8 | June 1, 2056 | May 31, 2061 | \$19.31 | \$292,000.08 | \$24,333.34 | | | |
| Occupied SF | 15,120 | 100.00% | | | Total | \$292,000.08 | \$24,333.34 | CAM/TAX/INS: | NNN | NNN |
| Vacant SF Total SF | 0 15,120 | 0.00% 100.00% | | | | | | Total: | NNN | NNN |

Demographics Report

| | 1 MILE | 3 MILES | 5 MILES |
|----------------------|----------|----------|-----------|
| Total population | 12,122 | 91,322 | 215,207 |
| Median age | 30.5 | 33.2 | 33.8 |
| Median age (male) | 30.1 | 32.2 | 32.5 |
| Median age (female) | 30.9 | 34.3 | 35.1 |
| Total households | 4,443 | 37,184 | 88,889 |
| Total persons per HH | 2.7 | 2.5 | 2.4 |
| Average HH income | \$43,565 | \$40,613 | \$45,120 |
| Average house value | \$93,889 | \$92,064 | \$108,351 |

^{*} Demographic data derived from 2010 US Census

Demographics Map



| POPULATION | 1 MILE | 3 MILES | 5 MILES |
|---------------------------------------|---------------------|-----------------------|-----------------------|
| Total population | 12,122 | 91,322 | 215,207 |
| Median age | 30.5 | 33.2 | 33.8 |
| Median age (Male) | 30.1 | 32.2 | 32.5 |
| Median age (Female) | 30.9 | 34.3 | 35.1 |
| | | | |
| HOUSEHOLDS & INCOME | 1 MILE | 3 MILES | 5 MILES |
| HOUSEHOLDS & INCOME Total households | 1 MILE 4,443 | 3 MILES 37,184 | 5 MILES 88,889 |
| | | | |
| Total households | 4,443 | 37,184 | 88,889 |

^{*} Demographic data derived from 2010 US Census



940 West Adams Street, Suite 200 Chicago, IL 60607 312.676.1874 synchicago.com